KISHINÆV



Location

131 km SE of Beltsy 47° 00′/28° 50′

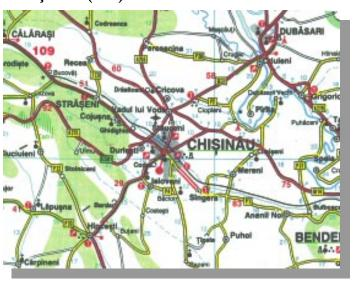
Region


Kishinev

Jewish Population, Pre-Holocaust

41,405 (36% of the general population in 1930)

CHIŞINĂU (ROM)





Town view, c. 1985





 Local pharmacy, c. 1930
 860
 ■ Palace Hotel, c. 1920
 861



■ A former synagogue, 1947



lacksquare Entrance to the only operating synagogue on the left, 1993







lacksquare Interior of the above synagogue, 1993 864




 \blacksquare Interior of the synagogue on the facing page, 1993





 \blacksquare Interior of the synagogue on the facing page, 1993



Town view, early 1900s




Post office, c. 1920



■ Jewish cemetery, 1959 870



From left, Chaim, son of Feivish, died 1831. Center tombstone reads "Meir Dov, son of Yitzchak Aisik Ha-Levi, died 1831" (photo, 1959).




■ Monument commemorating the 1903 Kishinev Pogrom





Left, Sara-Rivka, died 1832, daughter of Asher Shmuel Right, Liba, died 1832, daughter of Yitzchak (photo, 1959)

■ Monument commemorating the 1903 Kishinev Pogrom



Left, tombstone of Josef Dvantman, died 1930, son of Mordechai Right, tombstone of Meyer Feigel, died 1935, son of David (photo, 1959)



Jewish cemetery, 1997





Holocaust memorial near the entrance of the Kishinev Ghetto (1941-1942). "Martyrs and Victims of the Kishinev Ghetto! We, the Living, Remember You" (in Romanian, Russian, Hebrew and Yiddish), 1998

877